Excellence in Exploration

Date: 21 April 2017 Number: 506/210417

EXPLORATION UPDATE: COMMONWEALTH GOLD-SILVER PROJECT, NEW SOUTH WALES

mpact.

MINERALS

- Preparations are underway for a follow up drill programme at Silica Hill and surrounding areas.
- A preliminary compilation of previous exploration data on Impact's extensive regional landholdings has identified numerous areas for follow up work.
- At the Greenobbys Prospect, the first regional prospect visited, an undrilled vein system at least 500 metres long has been identified and rock chip samples have returned up to 9 g/t gold and 215 g/t silver with associated metals suggesting similarities with Silica Hill.

Follow Up Drill Programme at Silica Hill

Preparations are well in hand for a major follow up drill programme to commence in May at Impact Minerals Limited's (ASX:IPT) 100% owned Commonwealth Project 100 km north of Orange in New South Wales.

Drill site and new track preparation will commence by the end of April following the recent renewal of the Land Access Agreement with the relevant landowner and a safety review of an area of steep terrain at the Silica Hill Prospect. Final negotiations with a drill contractor are also nearing completion.

A significant number of targets for follow up work have been identified over the past 16 months of intensive work by Impact, and these have been prioritised for drilling. An initial programme of 3,000 metres of RC and diamond drilling is planned for the priority areas with scope to extend the programme as warranted. The results of this work will be used in a new resource statement for the project later in 2017.

The main areas to be drill tested include:

the down dip and along trend extensions to the Silica Hill Prospect where Impact has discovered robust widths and grades of gold and silver over an area of 200 metres by 100 metres down to a depth of 120 metres below surface and with an average true thickness of at least between 50 metres and 70 metres (Figure 1). Drill intercepts include 74.5 metres at 2.9 g/t gold equivalent including 16 metres at 7 g/t gold equivalent as well as narrower zones of high grade gold and very high grades of silver including 0.9 metres at 3,150 g/t silver and 2 g/t gold (Figure 1 and see announcements dated 5th December 2016 and 22nd February 2017).

Excellence in Exploration

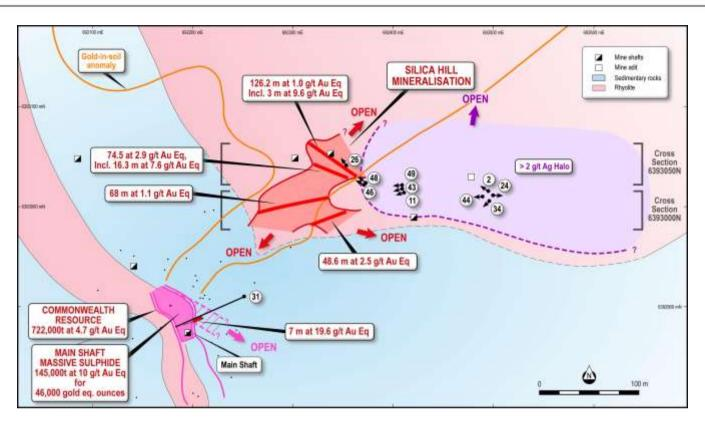


Figure 1. Significant drill intercepts and outline of mineralisation at Silica Hill and the northern end of the Commonwealth resource.

- Targets at depth and along trend from the Commonwealth resource (Main Shaft and Commonwealth South) about 100 metres south east of Silica Hill. A conductor that may represent massive sulphides has been identified at depth below the Commonwealth resource at Main Shaft (Figure 1 and see announcement <u>22nd February 2017</u>).
- 3. New Induced Polarisation targets at the Welcome Jack Prospect. Field checking and a soil geochemistry survey have recently been completed over this area with results due in May.

Regional Targets

Over the past few years Impact has staked a large tenement holding surrounding the Commonwealth Project and the company is now one of the largest land holders in this part of the Lachlan Fold Belt, one of Australia's most prolific mining regions (Figure 2 and see announcement <u>14th October 2016</u>).

The tenements were staked on the predication that the majority of previous exploration in the region was focussed on porphyry copper-gold mineralisation in rocks of Ordovician age. Impact's discovery of significant mineralisation at Commonwealth in rocks of Silurian age has demonstrated that these younger rocks are also highly prospective but have been very poorly explored.

Excellence in Exploration

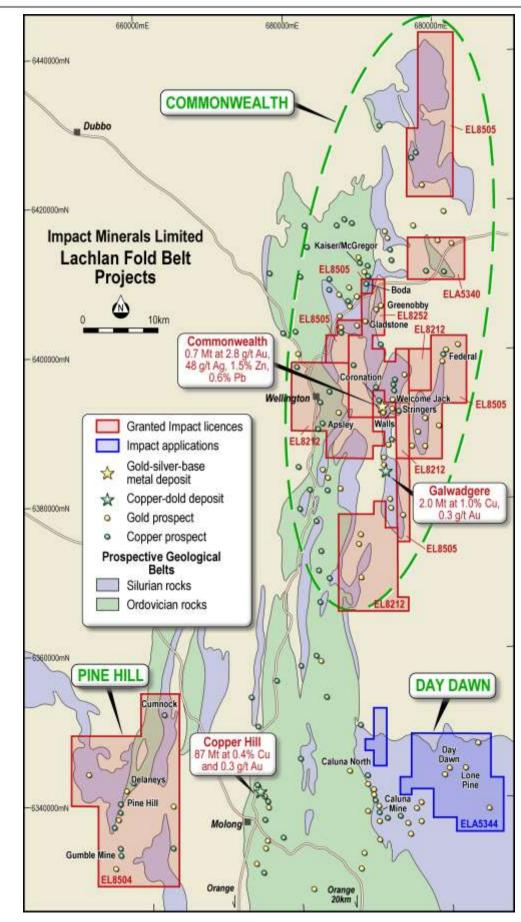


Figure 2. Impact Minerals Limited's ground holding in the Lachlan Fold Belt Work has recently commenced on a compilation and synthesis of the previous exploration data and it is evident that a significant number of areas will be identified that require follow up work. Negotiations are in progress with relevant landowners for Land Access Agreements to gain entry to some of the priority areas.

Initial field checking at the Greenobbys Prospect, where access was allowed for reconnaissance work without a Land Access Agreement, has returned very encouraging results.

The prospect is centred on an east-west trending fault and vein system within a large granite body and close to the contact with surrounding Silurian volcanic rocks. There are a number of shallow pits along the vein system which is at least 500 m long and 7 grab samples were collected over 400 metres of this trend (Figure 3).

All seven samples returned significant results with grade ranges of: **0.1 to 9.5 g/t gold** (Figure 3), **4 to 215 g/t (7 ounces) silver** with associated copper, lead, zinc, molybdenum, bismuth, tungsten and tellurium. This metal association is similar to that at Silica Hill-Commonwealth.

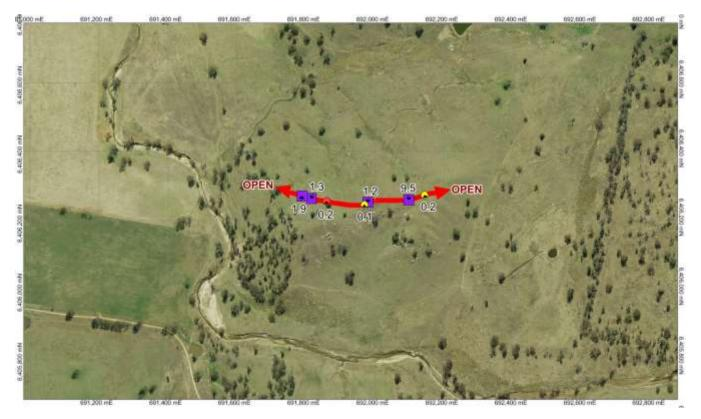


Figure 3. Gold results from the Greenobbys Prospect which comprises a line of workings and quartz veins at least 500 metres long and is undrilled.

This prospect is a priority area for follow up work including drilling and Land Access negotiations will be commenced in the coming Quarter.

These initial results are very encouraging and demonstrate the potential for further discoveries of high grade gold and silver deposits throughout Impact's significant ground holdings in the Lachlan Fold Belt.

Dr Michael G Jones Managing Director

The review of exploration activities and results contained in this report is based on information compiled by Dr Mike Jones, a Member of the Australian Institute of Geoscientists. He is a director of the company and works for Impact Minerals Limited. He has sufficient experience which is relevant to the style of mineralisation and types of deposits under consideration and to the activity which he is undertaking to qualify as a Competent Person as defined in the 2012 edition of the Australasian Code for Reporting of Exploration Results, Mineral Resources and Ore Reserves (the JORC Code). Dr Jones has consented to the inclusion in the report of the matters based on his information in the form and context in which it appears.

Impact Minerals confirms that it is not aware of any new information or data that materially affects the information included in the previous market announcements referred to and in the case of mineral resource estimates, that all material assumptions and technical parameters underpinning the estimates continue to apply and have not materially changed.

Excellence in Exploration

APPENDIX 1 - SECTION 1 SAMPLING TECHNIQUES AND DATA

Criteria	JORC Code explanation	Commentary
Sampling techniques	Nature and quality of sampling (e.g. cut channels, random chips, or specific specialised industry standard measurement tools appropriate to the minerals under investigation, such as down hole gamma sondes, or handheld XRF instruments, etc). These examples should not be taken as limiting the broad meaning of sampling.	Rock chip samples Random grab samples were taken at surface which represented favourable geology and alteration to known mineralisation in the region. Samples are variably weathered. Soil Samples About 250g of soil was taken from 15-20cm below surface and sieved to - 2mm size. Samples put in plastic snap seal bags. Samples were subsequently sieved to -250 micron at SGS Laboratories for assay by aqua regia digest. RC Drilling Reverse Circulation (RC) percussion drilling was used to produce a 1m bulk sample (~25kg) which was collected in plastic bags and representative 1m split samples (12.5%, or nominally 3kg) were collected using a riffle splitter and placed in a calico bag. The cyclone was cleaned out with compressed air at the end of each hole and periodically during the drilling. Holes were drilled to optimally intercept interpreted mineralised zones. Diamond Drilling Diamond drilling was used to produce drill core either with a diameter of 63.5 mm (HQ) or 47.6 mm (NQ).
	Include reference to measures taken to ensure sample representivity and the appropriate calibration of any measurement tools or systems used	 Rock chip samples Representative samples at each sample site weigh between 0.8 and 1.2 kg. Sample sites were chosen due to historic rock and soil assay results and the geophysical surveys conducted on the Commonwealth Project. Historic rock sample methods are unknown but are considered immaterial. Soil Samples and Drill Samples Sample representivity was ensured by a combination of Company Procedures regarding quality control (QC) and quality assurance / testing (QA). Examples of QC include (but are not limited to), daily workplace and equipment inspections, as well as drilling and sampling procedures. Examples of QA include (but are not limited to) collection of "field duplicates", the use of certified standards and blank samples approximately every 50 samples

Criteria	JORC Code explanation	Commentary
	Aspects of the determination of mineralisation that are Material to the Public Report. In cases where 'industry standard' work has been done this would be relatively simple (e.g. 'reverse circulation drilling was used to obtain 1 m samples from which 3 kg was pulverised to produce a 30 g charge for fire assay'). In other cases more explanation may be required, such as where there is coarse gold that has inherent sampling problems. Unusual commodities or mineralisation types (e.g. submarine nodules) may warrant disclosure of detailed information	Rock chip samplesRock samples were sent to SGS Perth where they were crushed, dried and pulverised (total prep) to produce a 25-30 g sub- samples for analysis initially by Aqua Regia digest with ICP-MS finish for base metals then by four acid digest with an ICP/AES finish for ore grade base metal samples and lead collection fire assay with AAS finish for gold.Soil SamplesSoil samples were sent to ACME Laboratories in Vancouver for analysis by aqua regia digest or to SGS Laboratories in Perth for analysis by the MMI digest.RC and diamond drill samplesRC samples and cut samples of core were submitted to ALS in Orange, NSW. Laboratory sample preparation involved: sample crushed to 70% less than 2mm, riffle/rotary split off 1 kg, pulverise split to >85% passing 75 microns.RC samples analysed by MEICP41 or MEOG46 for ore grade samples, aqua region digest with ICP OES analysis and AA24 fire assa with AAS finish.Historical diamond and RC samples were sent to Fox Anamet, Brookvale NSW where gold was determined by fire assay, base metals by DCP and AAS methods.Weathered samples contained gossanous sulphide material and fresh samples containing visible pyrite, galena, sphalerite and chalcopyrite.
Drilling techniques	Drill type (e.g. core, reverse circulation, open-hole hammer, rotary air blast, auger, Bangka, sonic, etc) and details (e.g. core diameter, triple or standard tube, depth of diamond tails, face- sampling bit or other type, whether core is oriented and if so, by what method, etc).	Diamond drilling accounts for about 50 % of the drilling and comprises NQ (47.6 mm diameter) and HQ (63.5 mm diameter) size core. Impact diamond core is triple tube and is oriented. Historical diamond core was not oriented. RC drilling accounts for about 50% of the drilling and comprises 4 inch hammer.
Drill sample recovery	Method of recording and assessing core and chip sample recoveries and results assessed	Diamond core recoveries for all holes are logged and recorded. Recoveries are estimated to be approximately >97% for the Commonwealth Project. No significant core loss or sample recovery problems are observed in the drill core or historic reports. samples were visually checked for recovery, moisture and contamination.
	Measures taken to maximise sample recovery and ensure representative nature of the samples	Diamond core is reconstructed into continuous runs on an angle iron cradle for orientation marking. Depths are checked agains the depth given on the core blocks and rod counts are routinely carried out by the driller. The RC samples are collected by plastic bag directly from the rig-mounted cyclone and laid directly on the ground in rows of 10. The drill cyclone and sample buckets are cleaned between rod-changes and after each hole to minimise down-hole and/or cross contamination.
	Whether a relationship exists between sample recovery and grade and whether sample bias may have occurred due to preferential loss/gain of fine/coarse material.	No sample bias has been established.
Logging	Whether core and chip samples have been geologically and geotechnically logged to a level of detail to support appropriate Mineral Resource estimation, mining studies and metallurgical studies.	Geological logging of samples followed company and industry common practice. Qualitative logging of samples included (but no limited to); lithology, mineralogy, alteration, veining and weathering. Diamond core logging included additional fields such as structure and geotechnical parameters. Magnetic Susceptibility measurements were taken for each 1m RC sample and each 1m diamond core interval. For diamond core, information on structure type, dip, dip direction, texture, shape and fill material has been recorded in the log RQD data has been recorded on selected diamond holes. Handheld XRF analysis was completed at 50 cm and 1 m intervals on diamond core and for every metre for RC samples.

Criteria	JORC Code explanation	Commentary
	Whether logging is qualitative or quantitative in nature. Core (or costean, channel, etc) photography.	All logging is quantitative, based on visual field estimates. Systematic photography of the diamond core in the wet and dry form was completed. Chip trays with representative 1m RC samples were collected and photographed then stored for future reference.
	The total length and percentage of the relevant intersections logged	All diamond drill holes were logged in full. All RC chips samples were geologically logged by Impact's on-site geologist on a 1m basis, with digital capture in the field. Detailed diamond core logging, with digital capture was conducted for 100% of the core by Impact's on-site geologist.
Sub-sampling techniques and sample preparation	If core, whether cut or sawn and whether quarter, half or all core taken.	All core samples were sampled by half core. Selected intervals of quarter core will be selected for check assays if required.
	If non-core, whether riffled, tube sampled, rotary split, etc and whether sampled wet or dry.	RC samples were split using a riffle splitter.
	For all sample types, the nature, quality and appropriateness of the sample preparation technique.	Company procedures were followed to ensure sub-sampling adequacy and consistency. These included (but were not limited to) daily work place inspections of sampling equipment and practices, as well as sub-sample duplicates ("field duplicates").
	Quality control procedures adopted for all sub-sampling stages to maximise representivity of samples.	Laboratory QC procedures for rock sample assays involve the use of internal certified reference material as assay standards, alon with blanks, duplicates and replicates. The QC procedure for historical diamond and RC samples is unknown but considered immaterial.
	Measures taken to ensure that the sampling is representative of the in situ material collected, including for instance results for field duplicate/second-half sampling.	Sample duplicates from the historical drilling were taken from selected intervals and compared to the original assay. Quarter corr was taken for diamond samples and riffle resplits for RC samples.
	Whether sample sizes are appropriate to the grain size of the material being sampled.	The samples sizes at Commonwealth are considered appropriate since gold has been identified as predominantly fine-grained by thin section analysis which would indicate the nugget effect is minimal.
Quality of assay data and laboratory tests	The nature, quality and appropriateness of the assaying and laboratory procedures used and whether the technique is considered partial or total.	An industry standard fire assay technique for samples using lead collection with an Atomic Absorption Spectrometry (AAS) finish was used for gold and aqua regia digest for base metals and silver. The quality of historical drill sample assays is unknown, however this is considered immaterial at this stage of exploration.
	For geophysical tools, spectrometers, handheld XRF instruments, etc, the parameters used in determining the analysis including instrument make and model, reading times, calibrations factors applied and their derivation, etc.	No geophysical tools were used to determine material element concentrations. A handheld XRF was used for qualitative analysis only.
	Nature of quality control procedures adopted (e.g. standards, blanks, duplicates, external laboratory checks) and whether acceptable levels of accuracy (i.e. lack of bias) and precision have been established.	For the rock chips, quality control procedures for assays were followed via internal laboratory protocols. Accuracy and precision are within acceptable limits. The quality control of historical drill sample assays is unknown, however this is considered immaterial at this stage of exploration
Verification of sampling and assaying	The verification of significant intersections by either independent or alternative company personnel.	Significant intersections from drilling have not been verified by independent or alternative companies. This is not required at this stage of exploration.

Criteria	JORC Code explanation	Commentary
	The use of twinned holes.	Two twin diamond holes versus historic RC holes have been drilled at Commonwealth South and Main Shaft.
	Documentation of primary data, data entry procedures, data verification, data storage (physical and electronic) protocols.	Primary assay data for rock chips has been entered into standard Excel templates for plotting in Mapinfo and Target. All historica drill data has been entered digitally by previous explorers and verified internally by Impact.
	Discuss any adjustment to assay data.	No significant adjustments have been required.
Location of data points	Accuracy and quality of surveys used to locate drillholes (collar and down-hole surveys), trenches, mine workings and other locations used in Mineral Resource estimation.	Recent drill holes have been located by DGPS. Historical drill holes and mine shafts have been verified by DGPS.
	Specification of the grid system used.	The grid system for Commonwealth is MGA_GDA94, Zone 55.
	Quality and adequacy of topographic control.	Standard government topographic maps have been used for topographic validation. The DGPS is considered sufficiently accurate for elevation data. For the diamond holes, down-hole single shot surveys were conducted by the drilling contractor. Surveys were conducted at 6m, 18, 30m and then approximately every 30m down-hole. For the RC drill holes, downhole dip surveys were taken at approximately 30m intervals and at the bottom of the hole.
Data spacing and distribution	Data spacing for reporting of Exploration Results.	Drill spacing of drill holes ranges between 10 and 30 m which is considered adequate for Exploration Results.
	Whether the data spacing and distribution is sufficient to establish the degree of geological and grade continuity appropriate for the Mineral Resource and Ore Reserve estimation procedure(s) and classifications applied.	Drill spacing of drill holes ranges between 10 and 50 m and may be considered adequate for Mineral Resource and Ore reserve estimation procedures. However estimations of grade and tonnes have not yet been made.
	Whether sample compositing has been applied.	Sample compositing has been applied for quoting drill composite results only.
Orientation of data in relation to geological structure	Whether the orientation of sampling achieves unbiased sampling of possible structures and the extent to which this is known, considering the deposit type.	Drilling is oriented sub-perpendicular to the mineralised trend and stratigraphic contacts as determined by field data and cross section interpretation.
	If the relationship between the drilling orientation and the orientation of key mineralised structures is considered to have introduced a sampling bias, this should be assessed and reported if material.	No significant sample bias has been identified from drilling due to the optimum drill orientation described above. Where present sample bias will be reported.
Sample security	The measures taken to ensure sample security.	For rock samples, chain of custody is managed by Impact Minerals Ltd. Samples for Commonwealth are delivered by Impact Minerals Ltd personnel to ALS in Orange, NSW or to SGS Perth for prep and assay. Whilst in storage, they are kept in a locked yard. Tracking sheets have been set up to track the progress of batches of samples. Security of historic drill samples is unknown however is considered immaterial.
Audits or reviews	The results of any audits or reviews of sampling techniques and data.	A review of the sampling techniques and data both of historic drill holes and of Impact's procedures has been completed by Optiro Consultants of Perth, WA.

Excellence in Exploration

Criteria	JORC Code explanation	Commentary
Mineral tenement and land tenure status	Type, reference name/number, location and ownership including agreements or material issues with third parties such as joint ventures, partnerships, overriding royalties, native title interests, historical sites, wilderness or national park and environmental settings.	The Commonwealth Project currently comprises 3 exploration licences covering 315 km ² . The tenements are held 100% by Endeavour Minerals Pty Ltd, a subsidiary company of Impact Minerals Limited. No aboriginal sites or places have been declared or recorded in areas where Impact is currently exploring. There are no national parks over the license area.
	The security of the tenure held at the time of reporting along with any known impediments to obtaining a licence to operate in the area.	The tenements are in good standing with no known impediments.
Exploration done by other parties	Acknowledgment and appraisal of exploration by other parties.	A total of 66 drillholes have been completed over 300 m strike between the Commonwealth main shaft and Commonwealth South by previous explorers to an average depth of 53 m.
Geology	Deposit type, geological setting and style of mineralisation.	The Commonwealth and Commonwealth South deposits are considered gold-rich volcanic hosted massive sulphide (VMS) deposits that occur at and below the contact with a porphyrictic rhyolite and overlying volcanic sedimentary rocks. The mineralisation may have been overprinted by epithermal mineralisation.
Drill hole Information	 A summary of all information material to the understanding of the exploration results including a tabulation of the following information for all Material drill holes: easting and northing of the drill hole collar elevation or RL (Reduced Level – elevation above sea level in metres) of the drill hole collar dip and azimuth of the hole down hole length and interception depth hole length. 	See Table in text.
Data aggregation methods	In reporting Exploration Results, weighting averaging techniques, maximum and/or minimum grade truncations (e.g. cutting of high grades) and cut-off grades are usually Material and should be stated.	All reported assays have been length weighted. No top cuts have been applied. A nominal cut-off of approximately 0.5 g/t Au has been applied.
	Where aggregate intercepts incorporate short lengths of high grade results and longer lengths of low grade results, the procedure used for such aggregation should be stated and some typical examples of such aggregations should be shown in detail.	High grade massive sulphide intervals internal to broader zones of disseminated sulphide mineralisation are reported as included intervals.
	The assumptions used for any reporting of metal equivalent values should be clearly stated.	Gold equivalent values have been used in the long section. Metal prices used for the gold equivalent were \$1,650 for gold and \$30 for silver. Given the high grade results, it is assumed that very high recoveries will be achieved. However no metallurgical studies have been completed to verify this. Such studies will be done as and when appropriate.

SECTION 2 REPORTING OF EXPLORATION RESULTS

Criteria	JORC Code explanation	Commentary
Relationship between mineralisation widths and intercept lengths	These relationships are particularly important in the reporting of Exploration Results. If the geometry of the mineralisation with respect to the drill hole angle is known, its nature should be reported. If it is not known and only the down hole lengths are reported, there should be a clear statement to this effect (e.g. 'down hole length, true width not known').	Historical drill holes to date have been sub-perpendicular to the mineralised trend and stratigraphy so intervals are close to true width or otherwise stated.
Diagrams	Appropriate maps and sections (with scales) and tabulations of intercepts should be included for any significant discovery being reported These should include, but not be limited to a plan view of drill hole collar locations and appropriate sectional views.	Refer to Figures in body of text.
Balanced reporting	Where comprehensive reporting of all Exploration Results is not practicable, representative reporting of both low and high grades and/or widths should be practiced to avoid misleading reporting of Exploration Results.	All results reported are representative
Other substantive exploration data	Other exploration data, if meaningful and material, should be reported including (but not limited to): geological observations; geophysical survey results; geochemical survey results; bulk samples – size and method of treatment; metallurgical test results; bulk density, groundwater, geotechnical and rock characteristics; potential deleterious or contaminating substances.	Assessment of other substantive exploration data is not yet complete however considered immaterial at this stage.
Further work	The nature and scale of planned further work (e.g. tests for lateral extensions or depth extensions or large-scale step-out drilling). Diagrams clearly highlighting the areas of possible extensions, including the main geological interpretations and future drilling areas, provided this information is not commercially sensitive	Follow up work programmes will be subject to interpretation of recent and historic results which is ongoing.