Excellence in Exploration

### ASX ANNOUNCEMENT

Date: 25 July 2016 Number: 477/250716

#### SIGNIFICANT EXPANSION OF COMMONWEALTH DRILL PROGRAMME, NSW

mpact.

MINERALS

#### SILICA HILL

- Three new drill targets identified from drill assays and breakthrough in understanding of the controls on high grade mineralisation.
- Two targets to be tested as part of ongoing drill programme and both close to previous drill intercept of 20 metres at 44 g/t silver.
- Target 1 lies beneath new near surface thick drill intercept of: 39 metres at 0.3 g/t gold and 16 g/t silver (0.6 g/t gold equivalent) from 5 metres *including* 7 metres at 0.4 g/t gold and 26 g/t silver (0.7 g/t gold equivalent) from 37 metres.
- Target 2 is a structural target at the lower contact of the Silica Hill rhyolite.
- High grade silver mineralisation at Silica Hill and Main Shaft likely to be part of the same system. Structures that link the two are priority areas for further follow up.

#### WALLS PROSPECT

• Follow up drill holes to be completed along trend from the maiden drill hole at the Walls Prospect on the Welcome Jack Trend 1.2 km east of Commonwealth that returned:

20 m at 0.5 g/t gold and 27 g/t silver (1 g/t gold equivalent from 55 m *including* 1 m at 2.9 g/t gold and 144 g/t silver and 1.1% zinc (5.7 g/t gold equivalent).

#### **COMMONWEALTH SOUTH**

• Further drill holes to test for down hole EM conductor close to recent drill intercept of 13.6 metres at 2.1 g/t gold, 21 g/t silver, 0.4% zinc and 0.2% lead (2.6 g/t gold equivalent) *including* 0.6 metres at 10.8 g/t gold, 44 g/t silver, 2.5% zinc and 1% lead.

#### FURTHER DRILLING IN PROGRESS

- Drilling is still in progress with assay results expected from Commonwealth South and Doughnut.
- Drill programme significantly delayed by heavy rainfalls over the past six weeks.

\* Gold equivalency calculations are shown at the end of this report. Investors are advised to review these in conjunction with the text.

Impact Minerals Limited's (ASX:IPT) ongoing reverse circulation (RC) and diamond drill programme at the 100% owned Commonwealth Project 100 km north of Orange in NSW is to be extended by about 25% (1,000 metres) to follow up encouraging assay results from the Silica Hill, Walls and Commonwealth Prospects.

The drill programme is testing a number of targets identified by Impact at four separate locations: the Commonwealth deposit, Silica Hill, the Walls- Welcome Jack Trend, and Doughnut. The programme has been delayed significantly by heavy rainfall that has affected the area over the past six weeks.

#### SILICA HILL

Three new drill targets have been identified at Silica Hill following the recognition by Impact of two important controls to the higher grade mineralisation in the Silica Hill-Commonwealth deposit area together with assays from recent drill holes (Figures 1 and 2). Two of the targets will be drilled as part of the current programme with the third area likely to require a new drill permit from the NSW Department of Mines.

The two controls on higher grade gold, silver and base metal mineralisation are:

- 1. where black shale units intersect the main rhyolite unit at the Commonwealth deposit; and
- 2. where variably oriented faults cross-cut both the lower contact of the Silica Hill rhyolite and the upper and lower contacts of the Commonwealth rhyolite.

This is an important breakthrough for Impact and is helping drive a reinterpretation of the controls on the mineralisation throughout the Commonwealth area.

#### Target 1

At Silica Hill, Hole CMIPT026 was drilled in this programme to test coincident gold-silver soil geochemistry and Induced Polarisation geophysical anomalies and returned:

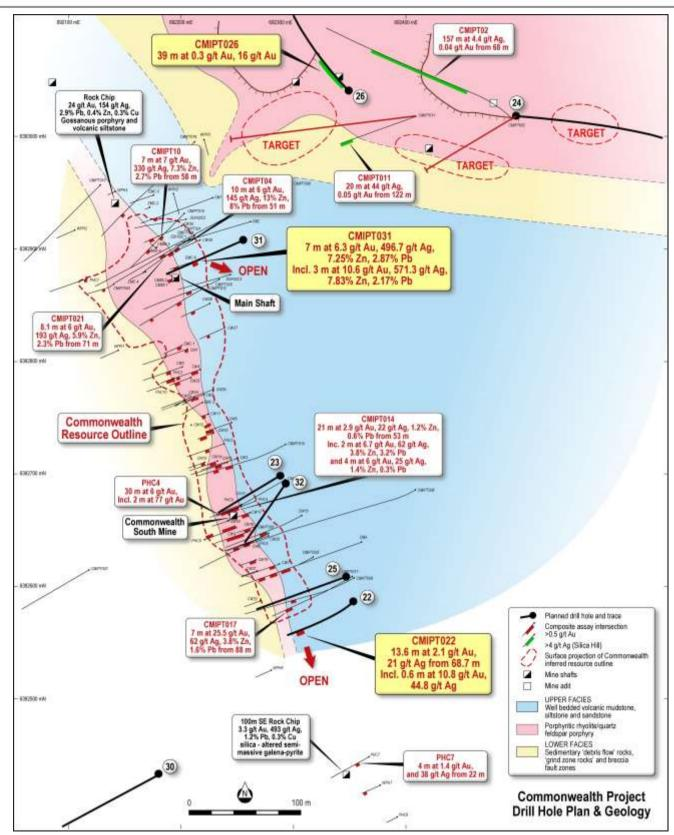
### 39 metres at 0.3 g/t gold and 16 g/t (half an ounce) silver (0.6 g/t gold equivalent) from 5 metres including 7 metres at 0.6 g/t gold and 8 g/t silver from 16 metres

and also including 7 metres at 0.4 g/t gold and 26 g/t silver (0.7 g/t gold equivalent) from 37 metres.

This near surface intercept is exceptionally thick and is interpreted to represent a steeply dipping zone of gold-and-silver-mineralised structures.

Further drilling is required down dip below this zone and in particular where it intersects the lower contact of the Silica Hill rhyolite. This target will be tested in the current programme.

The target is also interpreted to be a location where black shales (identified in previous Hole CMIPT006) may intersect the lower contact of the Silica Hill rhyolite (Figure 2). It is also close to Impact's previous drill intercept of 20 m at 44 g/t silver (1.5 ounces) from 122 metres in CMIPT011 (Figures 1 and 2). In this hole the silver mineralisation occurs immediately below the Silica Hill rhyolite.



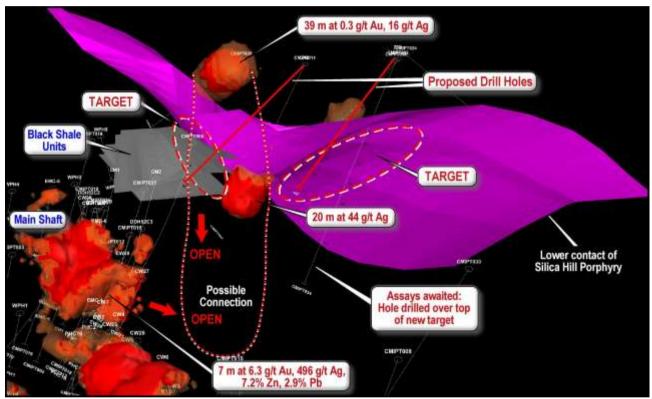
**Figure 1.** Drill plan at Commonwealth with the location of the recent drill holes (black bold) and significant intercepts from this (yellow callout) and previous drill programmes. New target areas at Silica Hill are also shown.

CMIPT026 also intersected a 10 cm thick sulphide vein in altered volcanic rocks at 164 metres down hole which returned very high grades of up to 400 g/t silver with the hand held pXRF instrument (Figure 3).

An assay of a 0.7 metre intercept that includes this vein returned:

#### 0.04 g/t gold, 57.6 ppm silver, 120 ppm copper, 488 ppm zinc and 230 ppm lead.

This is encouraging for the discovery of thicker veins of this style of mineralisation close to the footwall contact of the Silica Hill rhyolite.



**Figure 2.** 3D view of the Main Shaft-Silica Hill area looking north east and showing the two targets to be drill tested. A possible target at depth is shown where the mineralisation at Silica Hill may link with Main Shaft.



**Figure 3.** High grade silver-pyrite vein from CMIPT026. The vein contains up to 400 g/t silver as measured with the hand held XRF instrument.

#### Target 2

Hole CMIPT034 was drilled to test an IP anomaly along trend from CMIPT011 and assays are still awaited. The hole intersected the lower contact of the Silica Hill rhyolite much closer to surface than anticipated at 60 metres down hole. Accordingly there is a marked deflection or jog in the contact of the porphyry at this position and it is likely that Hole 034 was drilled over the top of the target area. A second hole is required to test this.

A fault zone up to several metres wide and containing anomalous arsenic and copper readings in the hand held XRF instrument was intersected at about 208 metres down hole. Poor ground conditions resulted in the hole being stopped at 223 metres.

#### Target 3

CMIPT024 was drilled to test a strong IP anomaly with a coincident gold-silver-arsenic mercurymolybdenum-thallium-in soil geochemistry.

The entire hole intersected extensive silica-iron sulphide altered rhyolite and there were no significant assays. Accordingly no explanation for the soil anomaly was found. However, the prospective lower contact of the rhyolite was not intersected and the intersection of the IP anomaly with the lower contact is a prime target that remains to be tested.

The target may not be accessible from the current pads and further drill permits may be required before drilling can commence. This will be reassessed contingent on the results of drilling at Targets 1 and 2.

#### Connection between mineralisation at Main Shaft and Silica Hill

Ongoing studies by Impact now suggest that the mineralisation at Silica Hill and Main Shaft may be linked at depth. There is a clear overlap in the nature and style of mineralisation, in particular silver, as well as the alteration minerals between the two prospects. Areas where the two styles of mineralisation connect will be priority target areas.

Very high grade silver values of almost 1 kg/tonne over 1 metre were returned in this programme from Hole CMIPT031 at Main Shaft in a 7 metre thick zone of massive sulphide mineralisation that returned:

### 7 metres at 6.3 g/t gold, 496 g/t silver (15.9 ounces), 7.2% zinc, 2.9% lead and 0.2% copper (17.7 g/t gold equivalent) from 91 metres

*including* **3 metres at 10.6 g/t gold, 571 g/t silver (18.4 ounces), 7.8% zinc, 2.1% lead and 0.2% copper (23.0 g/t gold equivalent) from 92 metres and** 

### also including 1 metre at 2.5 g/t gold, 979 g/t silver (31.5 ounces), 8.3% zinc, 4.4% lead and 0.1% copper (21.4 g/t gold equivalent) from 95 metres.

This intercept is open down dip, beneath the silver-rich intercepts at Silica Hill (Figure 2). Further drilling here will require new drill permits.

#### WALLS PROSPECT

The maiden drill hole at the Walls Prospect located 1.2 km east of Commonwealth identified a 20 metre thick zone (true width) of gold and silver mineralisation. The prospect lies at the southern end of the Welcome Jack Trend which extends over a strike length of at least one kilometre and has not been previously drill tested (Figure 4).

The maiden exploration drill hole CMIPT027 returned a very encouraging thick and robust intercept of:

20 m at 0.5 g/t gold and 27 g/t silver (1 g/t gold equivalent) from 55 metres down hole: including 12 m at 0.7 g/t gold and 42 g/t (one and a half ounces) of silver (1.3 g/t gold equivalent) including 1 m at 2.9 g/t gold and 144 g/t silver and 1.1% zinc (5.7 g/t gold equivalent) from 57 metres.

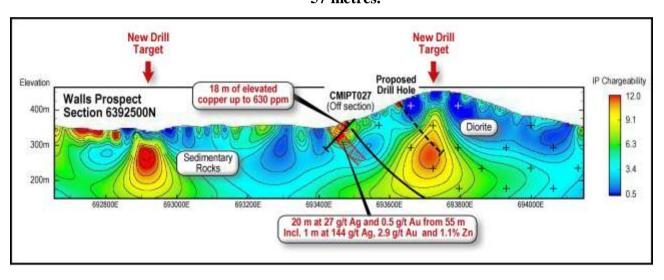


Figure 4. Cross section through the Walls Prospect with drill results and IP anomalies

This 20 m thick zone of silver-gold mineralisation at about 50 m from surface is interpreted to be the down dip extension of high grade veins mined at surface where previous explorers returned rock chip assays of up to 15 g/t gold and 600 g/t silver (see announcement dated  $26^{\text{th}}$  April 2016).

The maiden drill result is highly encouraging for the discovery of further high grade gold-silver mineralisation and indicates the potential for near surface open pit resources at Walls.

Up to four RC holes will be completed to test the mineralisation along trend.

#### **COMMONWEALTH SOUTH**

Hole CMIPT022, drilled down plunge to previous mineralisation was designed to test a small down-hole EM conductor. The hole returned a thick mineralised intercept of:

#### 13.6 metres at 2.1 g/t gold, 21 g/t silver, 0.4% zinc and 0.2% lead (2.6 g/t gold equivalent) from 68.7 metres including 0.6 metres at 10.8 g/t gold, 44 g/t silver (1.5 ounces), 2.5% zinc and 1% lead (12.4 g/t gold equivalent)

This is a significant intercept and has extended Commonwealth South mineralisation for 30 metres along trend to the south and helped confirm the south plunge to the mineralisation (Figures 2 and 3).

However, no source for the conductor was found and accordingly a further drill hole is in progress to test for the source. The EM conductor may represent a position where black shale units intersect the main Commonwealth rhyolite unit and is therefore a target for possible further higher grade mineralisation.

### **Investment by Squadron Resources Pty Limited**

The Commonwealth gold-silver-zinc-lead project and also Impact's Broken Hill platinum-copper-nickel project are part of the investment agreement between Impact Minerals and Squadron Resources Pty Ltd, part of the Minderoo Group which represents the philanthropic and business interests of Andrew and Nicola Forrest (see announcement <u>17 July 2015</u>).

As part of the investment agreement, Squadron at its sole discretion, can invest a further A\$1 million into either or both of the projects to earn a 19.9% interest after Impact has spent a combined total of \$2.5 million on them.

It is anticipated that Impact will meet the \$2.5 million expenditure target in this Quarter.

#### Dr Michael G Jones Managing Director

The review of exploration activities and results contained in this report is based on information compiled by Dr Mike Jones, a Member of the Australian Institute of Geoscientists. He is a director of the company and works for Impact Minerals Limited. He has sufficient experience which is relevant to the style of mineralisation and types of deposits under consideration and to the activity which he is undertaking to qualify as a Competent Person as defined in the 2012 edition of the Australasian Code for Reporting of Exploration Results, Mineral Resources and Ore Reserves (the JORC Code). Dr Jones has consented to the inclusion in the report of the matters based on his information in the form and context in which it appears.

#### Excellence in Exploration

Hole Id	From	То	Interval	Au	٨σ	Zn	Pb	Cu	Au Equ g/t*	Cutoff	Prospect
		-			Ag		-				Prospect
CMIPT022	68.7	82.3	13.6	2.08	21.38	0.41	0.15	NSA	2.57	1 g/t Au	Commonwealth South
including	68.7	69.3	0.6	10.80	44.80	2.52	0.95	0.10	12.35	5 g/t Au	
also including	74	75	1	5.34	22.00	0.15	0.04	NSA	5.72	5 g/t Au	
_										0.1 g/t	
CMIPT024	142	150	8	0.18	6.60	0.02	NSA	NSA	0.28	Au	Silica Hill
CMIPT025	88.15	90.8	2.65	10.31	55.66	2.49	0.89	0.05	12.62	1g/t Au	Commonwealth South
including	89.2	90.1	0.9	23.30	94.60	3.55	1.64	0.09	26.97	20g/t Au	
										0.1 g/t	
CMIPT026	5	44	39	0.33	16.00	0.03	NSA	NSA	0.56	Au	Silica Hill
										20 g/t	
including	5	9	4	0.17	24.60	NSA	NSA	NSA	0.50	Ag	
	16	20	-	0.65	0.00	0.0-	0.04		0.70	0.5 g/t	
also including	16	23	7	0.65	8.09	0.05	0.01	NSA	0.78	Au	
also including	37	44	7	0.37	25.80	0.02	NSA	NSA	0.73	30 g/t Ag	
	07			0.07	20.00	0.01			0.70	0.1 g/t	
CMIPT027	55	75	20	0.50	27.30	0.11	0.05	NSA	0.94	Au	Walls Mine
										10 g/t	
including	55	67	12	0.68	41.80	0.17	0.08	NSA	1.35	Ag	
including	57	58	1	2.89	144.00	1.07	0.50	0.10	5.63	1 g/t Ag	
				Elevated Au from 10 to 36							
CMIPT028	142	147	15	ppb							Welcome Jack
CMIPT031	91	98	7	6.32	496.68	7.25	2.87	0.18	17.69	1 g/t Au	Main Shaft EM
										10 g/t	
including	92	95	3	10.61	571.33	7.83	2.17	0.22	23.02	Au	
				0.50						800g/t	
including	95	96	1	2.52	979.00	8.25	4.42	0.14	21.40	Ag	

#### Table 1. Summary of Drill Intercepts from Current Drill Programme.

							RC	Diamond	
Impact Collar	Easting	Northing	Planne	Di	Azimut	Elevatio	Metres	Metres	
ID	۸	^	d Depth	р	h	n	Drilled	Drilled	Prospect
CMIPT022	692348	6392583	110	-59	240	364		134.3	Commonwealth South EM
CMIPT023	692298	6392696	180	-68	250	351		126.4	Commonwealth South
CMIPT024	692501	6393012	200	-45	95	406	151.8	63.8	Silica Hill IP East
CMIPT025	692354	6392611	110	-45	240	370		125.7	Commonwealth South
CMIPT026	692354	6393041	200	-45	325	402	120	86.5	Silica Hill Gravity Geochem
CMIPT027	693500	6392470	120	-55	285	374	120		Walls
CMIPT028	693538	6393321	250	-55	270	498	159	ТВС	Welcome Jack
CMIPT029	393400	6393300	350	-50	270	563	151	ТВС	Welcome Jack
СМІРТ030	692180	6392430	200	-60	275	318.3	105	144.3	South Western Gravity
CMIPT031	692251	6392911	120	-65	243	354.5	120		Main Shaft EM
									Commonwealth South - south
CMIPT032	692307	6392663	140	-65	210	351	142		plunge
CMIPT033	692496	6392791	180	-65	270	340	135	51.6	Banana Gravity anomaly
CMIPT034	692492	6393013	230	-52	230	410	223.1		Silica Hill IP West
CMIPT035	692456	6393717	320	-55	285	602	99	9	Zinc Donut IP
CMIPT036	691910	6393591	130	-67	205	514	130		Zinc Donut Tonalite
CMIPT037	691743	6393592	120	-75	205	459	140		Zinc Donut Pear Gravity
CMIPT038	692060	6393888	180	-45	70	411	150		Zinc Donut Central IP
CMIPT039	692105	6392739	200	-45	245		159		Western Trend IP
CMIPT040	692456	6393717	320	-55	285	602		66	Zinc Donut IP
CMIPT041	692348	6392583	140	-66	240	364	140		Commonwealth South EM

 Table 2. Drill holes completed in current programme.

#### **APPENDIX 1 - SECTION 1 SAMPLING TECHNIQUES AND DATA**

Criteria	JORC Code explanation	Commentary			
Sampling techniques	Nature and quality of sampling (e.g. cut channels, random chips, or specific specialised industry standard measurement tools appropriate to the minerals under investigation, such as down hole gamma sondes, or handheld XRF instruments, etc). These examples should not be taken as limiting the broad meaning of sampling.	<ul> <li>Rock chip samples</li> <li>Random grab samples were taken at surface which represented favourable geology and alteration to known mineralisation in the region. Samples are variably weathered.</li> <li>Soil Samples</li> <li>About 250g of soil was taken from 15-20cm below surface and sieved to - 2mm size. Samples put in plastic snap seal bags.</li> <li>Samples were subsequently sieved to -250 micron at SGS Laboratories for assay by aqua regia digest.</li> <li>RC Drilling</li> <li>Reverse Circulation (RC) percussion drilling was used to produce a 1m bulk sample (~25kg) which was collected in plastic bags and representative 1m split samples (12.5%, or nominally 3kg) were collected using a riffle splitter and placed in a calico bag. The cyclone was cleaned out with compressed air at the end of each hole and periodically during the drilling. Holes were drilled to optimally intercept interpreted mineralised zones.</li> <li>Diamond Drilling</li> <li>Diamond drilling was used to produce drill core either with a diameter of 63.5 mm (HQ) or 47.6 mm (NQ).</li> </ul>			
	Include reference to measures taken to ensure sample representivity and the appropriate calibration of any measurement tools or systems used	<ul> <li>Rock chip samples</li> <li>Representative samples at each sample site weigh between 0.8 and 1.2 kg. Sample sites were chosen due to historic rock and soil assay results and the geophysical surveys conducted on the Commonwealth Project. Historic rock sample methods are unknown but are considered immaterial.</li> <li>Soil Samples and Drill Samples</li> <li>Sample representivity was ensured by a combination of Company Procedures regarding quality control (QC) and quality assurance / testing (QA).</li> <li>Examples of QC include (but are not limited to), daily workplace and equipment inspections, as well as drilling and sampling procedures.</li> <li>Examples of QA include (but are not limited to) collection of "field duplicates", the use of certified standards and blank samples approximately every 50 samples</li> </ul>			

Criteria	JORC Code explanation	Commentary
	Aspects of the determination of mineralisation that are Material to the Public Report. In cases where 'industry standard' work has been done this would be relatively simple (e.g. 'reverse circulation drilling was used to obtain 1 m samples from which 3 kg was pulverised to produce a 30 g charge for fire assay'). In other cases more explanation may be required, such as where there is coarse gold that has inherent sampling problems. Unusual commodities or mineralisation types (e.g. submarine nodules) may warrant disclosure of detailed information	Rock chip samplesRock samples were sent to SGS Perth where they were crushed, dried and pulverised (total prep) to produce a 25-30 g sub- samples for analysis initially by Aqua Regia digest with ICP-MS finish for base metals then by four acid digest with an ICP/AES finish for ore grade base metal samples and lead collection fire assay with AAS finish for gold.Soil SamplesSoil samples were sent to ACME Laboratories in Vancouver for analysis by aqua regia digest or to SGS Laboratories in Perth for analysis by the MMI digest.RC and diamond drill samplesRC samples and cut samples of core were submitted to ALS in Orange, NSW. Laboratory sample preparation involved: sample crushed to 70% less than 2mm, riffle/rotary split off 1 kg, pulverise split to >85% passing 75 microns.RC samples analysed by MEICP41 or MEOG46 for ore grade samples, aqua region digest with ICP OES analysis and AA24 fire assa with AAS finish.Historical diamond and RC samples were sent to Fox Anamet, Brookvale NSW where gold was determined by fire assay, base metals by DCP and AAS methods.Weathered samples contained gossanous sulphide material and fresh samples containing visible pyrite, galena, sphalerite and chalcopyrite.
Drilling techniques	Drill type (e.g. core, reverse circulation, open-hole hammer, rotary air blast, auger, Bangka, sonic, etc) and details (e.g. core diameter, triple or standard tube, depth of diamond tails, face- sampling bit or other type, whether core is oriented and if so, by what method, etc).	Diamond drilling accounts for about 50 % of the drilling and comprises NQ (47.6 mm diameter) and HQ (63.5 mm diameter) size core. Impact diamond core is triple tube and is oriented. Historical diamond core was not oriented. RC drilling accounts for about 50% of the drilling and comprises 4 inch hammer.
Drill sample recovery	Method of recording and assessing core and chip sample recoveries and results assessed	Diamond core recoveries for all holes are logged and recorded. Recoveries are estimated to be approximately >97% for the Commonwealth Project. No significant core loss or sample recovery problems are observed in the drill core or historic reports. samples were visually checked for recovery, moisture and contamination.
	Measures taken to maximise sample recovery and ensure representative nature of the samples	Diamond core is reconstructed into continuous runs on an angle iron cradle for orientation marking. Depths are checked agains the depth given on the core blocks and rod counts are routinely carried out by the driller. The RC samples are collected by plastic bag directly from the rig-mounted cyclone and laid directly on the ground in rows of 10. The drill cyclone and sample buckets are cleaned between rod-changes and after each hole to minimise down-hole and/or cross contamination.
	Whether a relationship exists between sample recovery and grade and whether sample bias may have occurred due to preferential loss/gain of fine/coarse material.	No sample bias has been established.
Logging	Whether core and chip samples have been geologically and geotechnically logged to a level of detail to support appropriate Mineral Resource estimation, mining studies and metallurgical studies.	Geological logging of samples followed company and industry common practice. Qualitative logging of samples included (but no limited to); lithology, mineralogy, alteration, veining and weathering. Diamond core logging included additional fields such as structure and geotechnical parameters. Magnetic Susceptibility measurements were taken for each 1m RC sample and each 1m diamond core interval. For diamond core, information on structure type, dip, dip direction, texture, shape and fill material has been recorded in the log RQD data has been recorded on selected diamond holes. Handheld XRF analysis was completed at 50 cm and 1 m intervals on diamond core and for every metre for RC samples.

Criteria	JORC Code explanation	Commentary
	Whether logging is qualitative or quantitative in nature. Core (or costean, channel, etc) photography.	All logging is quantitative, based on visual field estimates. Systematic photography of the diamond core in the wet and dry form was completed. Chip trays with representative 1m RC samples were collected and photographed then stored for future reference.
	The total length and percentage of the relevant intersections logged	All diamond drill holes were logged in full. All RC chips samples were geologically logged by Impact's on-site geologist on a 1m basis, with digital capture in the field. Detailed diamond core logging, with digital capture was conducted for 100% of the core by Impact's on-site geologist.
Sub-sampling techniques and sample preparation	If core, whether cut or sawn and whether quarter, half or all core taken.	All core samples were sampled by half core. Selected intervals of quarter core will be selected for check assays if required.
	If non-core, whether riffled, tube sampled, rotary split, etc and whether sampled wet or dry.	RC samples were split using a riffle splitter.
	For all sample types, the nature, quality and appropriateness of the sample preparation technique.	Company procedures were followed to ensure sub-sampling adequacy and consistency. These included (but were not limited to) daily work place inspections of sampling equipment and practices, as well as sub-sample duplicates ("field duplicates").
	Quality control procedures adopted for all sub-sampling stages to maximise representivity of samples.	Laboratory QC procedures for rock sample assays involve the use of internal certified reference material as assay standards, alor with blanks, duplicates and replicates. The QC procedure for historical diamond and RC samples is unknown but considered immaterial.
	Measures taken to ensure that the sampling is representative of the in situ material collected, including for instance results for field duplicate/second-half sampling.	Sample duplicates from the historical drilling were taken from selected intervals and compared to the original assay. Quarter cor was taken for diamond samples and riffle resplits for RC samples.
	Whether sample sizes are appropriate to the grain size of the material being sampled.	The samples sizes at Commonwealth are considered appropriate since gold has been identified as predominantly fine-grained by thin section analysis which would indicate the nugget effect is minimal.
Quality of assay data and laboratory tests	The nature, quality and appropriateness of the assaying and laboratory procedures used and whether the technique is considered partial or total.	An industry standard fire assay technique for samples using lead collection with an Atomic Absorption Spectrometry (AAS) finish was used for gold and aqua regia digest for base metals and silver. The quality of historical drill sample assays is unknown, however this is considered immaterial at this stage of exploration.
	For geophysical tools, spectrometers, handheld XRF instruments, etc, the parameters used in determining the analysis including instrument make and model, reading times, calibrations factors applied and their derivation, etc.	No geophysical tools were used to determine material element concentrations. A handheld XRF was used for qualitative analysis only.
	Nature of quality control procedures adopted (e.g. standards, blanks, duplicates, external laboratory checks) and whether acceptable levels of accuracy (i.e. lack of bias) and precision have been established.	For the rock chips, quality control procedures for assays were followed via internal laboratory protocols. Accuracy and precision are within acceptable limits. The quality control of historical drill sample assays is unknown, however this is considered immaterial at this stage of exploration
Verification of sampling and assaying	The verification of significant intersections by either independent or alternative company personnel.	Significant intersections from drilling have not been verified by independent or alternative companies. This is not required at thi stage of exploration.

Criteria	JORC Code explanation	Commentary				
	The use of twinned holes.	Two twin diamond holes versus historic RC holes have been drilled at Commonwealth South and Main Shaft.				
	Documentation of primary data, data entry procedures, data verification, data storage (physical and electronic) protocols.	Primary assay data for rock chips has been entered into standard Excel templates for plotting in Mapinfo and Target. All historica drill data has been entered digitally by previous explorers and verified internally by Impact.				
	Discuss any adjustment to assay data.	No significant adjustments have been required.				
Location of data points	Accuracy and quality of surveys used to locate drillholes (collar and down-hole surveys), trenches, mine workings and other locations used in Mineral Resource estimation.	Recent drill holes have been located by DGPS. Historical drill holes and mine shafts have been verified by DGPS.				
	Specification of the grid system used.	The grid system for Commonwealth is MGA_GDA94, Zone 55.				
	Quality and adequacy of topographic control.	Standard government topographic maps have been used for topographic validation. The DGPS is considered sufficiently accurate for elevation data. For the diamond holes, down-hole single shot surveys were conducted by the drilling contractor. Surveys were conducted at 6m, 18, 30m and then approximately every 30m down-hole. For the RC drill holes, downhole dip surveys were taken at approximately 30m intervals and at the bottom of the hole.				
Data spacing and distribution	Data spacing for reporting of Exploration Results.	Drill spacing of drill holes ranges between 10 and 30 m which is considered adequate for Exploration Results.				
	Whether the data spacing and distribution is sufficient to establish the degree of geological and grade continuity appropriate for the Mineral Resource and Ore Reserve estimation procedure(s) and classifications applied.	Drill spacing of drill holes ranges between 10 and 50 m and may be considered adequate for Mineral Resource and Ore reserve estimation procedures. However estimations of grade and tonnes have not yet been made.				
	Whether sample compositing has been applied.	Sample compositing has been applied for quoting drill composite results only.				
Orientation of data in relation to geological structure	Whether the orientation of sampling achieves unbiased sampling of possible structures and the extent to which this is known, considering the deposit type.	Drilling is oriented sub-perpendicular to the mineralised trend and stratigraphic contacts as determined by field data and cross section interpretation.				
	If the relationship between the drilling orientation and the orientation of key mineralised structures is considered to have introduced a sampling bias, this should be assessed and reported if material.	No significant sample bias has been identified from drilling due to the optimum drill orientation described above. Where present sample bias will be reported.				
Sample security	The measures taken to ensure sample security.	For rock samples, chain of custody is managed by Impact Minerals Ltd. Samples for Commonwealth are delivered by Impact Minerals Ltd personnel to ALS in Orange, NSW or to SGS Perth for prep and assay. Whilst in storage, they are kept in a locked yard. Tracking sheets have been set up to track the progress of batches of samples. Security of historic drill samples is unknown however is considered immaterial.				
Audits or reviews	The results of any audits or reviews of sampling techniques and data.	A review of the sampling techniques and data both of historic drill holes and of Impact's procedures has been completed by Optiro Consultants of Perth, WA.				

#### Excellence in Exploration

Criteria	JORC Code explanation	Commentary
Mineral tenement and land tenure status	Type, reference name/number, location and ownership including agreements or material issues with third parties such as joint ventures, partnerships, overriding royalties, native title interests, historical sites, wilderness or national park and environmental settings.	The Commonwealth Project currently comprises 3 exploration licences covering 315 km <sup>2</sup> . The tenements are held 100% by Endeavour Minerals Pty Ltd, a subsidiary company of Impact Minerals Limited. No aboriginal sites or places have been declared or recorded in areas where Impact is currently exploring. There are no national parks over the license area.
	The security of the tenure held at the time of reporting along with any known impediments to obtaining a licence to operate in the area.	The tenements are in good standing with no known impediments.
Exploration done by other parties	Acknowledgment and appraisal of exploration by other parties.	A total of 66 drillholes have been completed over 300 m strike between the Commonwealth main shaft and Commonwealth South by previous explorers to an average depth of 53 m.
Geology	Deposit type, geological setting and style of mineralisation.	The Commonwealth and Commonwealth South deposits are considered gold-rich volcanic hosted massive sulphide (VMS) deposits that occur at and below the contact with a porphyrictic rhyolite and overlying volcanic sedimentary rocks. The mineralisation may have been overprinted by epithermal mineralisation.
Drill hole Information	<ul> <li>A summary of all information material to the understanding of the exploration results including a tabulation of the following information for all Material drill holes: <ul> <li>easting and northing of the drill hole collar</li> <li>elevation or RL (Reduced Level – elevation above sea level in metres) of the drill hole collar</li> <li>dip and azimuth of the hole</li> <li>down hole length and interception depth</li> <li>hole length.</li> </ul></li></ul>	See Table in text.
Data aggregation methods	In reporting Exploration Results, weighting averaging techniques, maximum and/or minimum grade truncations (e.g. cutting of high grades) and cut-off grades are usually Material and should be stated.	All reported assays have been length weighted. No top cuts have been applied. A nominal cut-off of approximately 0.5 g/t Au has been applied.
	Where aggregate intercepts incorporate short lengths of high grade results and longer lengths of low grade results, the procedure used for such aggregation should be stated and some typical examples of such aggregations should be shown in detail.	High grade massive sulphide intervals internal to broader zones of disseminated sulphide mineralisation are reported as included intervals.
	The assumptions used for any reporting of metal equivalent values should be clearly stated.	Gold equivalent values have been used in the long section. Metal prices used for the gold equivalent were \$1,650 for gold and \$30 for silver. Given the high grade results, it is assumed that very high recoveries will be achieved. However no metallurgical studies have been completed to verify this. Such studies will be done as and when appropriate.

#### SECTION 2 REPORTING OF EXPLORATION RESULTS

Criteria	JORC Code explanation	Commentary
Relationship between mineralisation widths and intercept lengths	These relationships are particularly important in the reporting of Exploration Results. If the geometry of the mineralisation with respect to the drill hole angle is known, its nature should be reported. If it is not known and only the down hole lengths are reported, there should be a clear statement to this effect (e.g. 'down hole length, true width not known').	Historical drill holes to date have been sub-perpendicular to the mineralised trend and stratigraphy so intervals are close to true width or otherwise stated.
Diagrams	Appropriate maps and sections (with scales) and tabulations of intercepts should be included for any significant discovery being reported These should include, but not be limited to a plan view of drill hole collar locations and appropriate sectional views.	Refer to Figures in body of text.
Balanced reporting	Where comprehensive reporting of all Exploration Results is not practicable, representative reporting of both low and high grades and/or widths should be practiced to avoid misleading reporting of Exploration Results.	All results reported are representative
Other substantive exploration data	Other exploration data, if meaningful and material, should be reported including (but not limited to): geological observations; geophysical survey results; geochemical survey results; bulk samples – size and method of treatment; metallurgical test results; bulk density, groundwater, geotechnical and rock characteristics; potential deleterious or contaminating substances.	Assessment of other substantive exploration data is not yet complete however considered immaterial at this stage.
Further work	The nature and scale of planned further work (e.g. tests for lateral extensions or depth extensions or large-scale step-out drilling). Diagrams clearly highlighting the areas of possible extensions, including the main geological interpretations and future drilling areas, provided this information is not commercially sensitive	Follow up work programmes will be subject to interpretation of recent and historic results which is ongoing.